



Planning, Environment & Economy, Flintshire County Council, County Hall, Mold, Flintshire, CH7 6NF.

Chief Officer: Mr Andrew Farrow

Legend



Planning Application Site



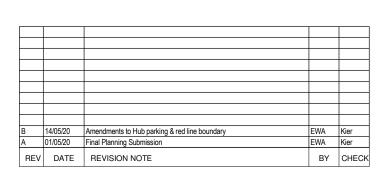
Adopted Flintshire Unitary Development Plan Settlement Boundary This plan is based on Ordnance Survey Material with the permission of the Controller of Her Majesty's Stationery Office. © Crown Copyright. Unauthorised reproduction infringes Crown Copyright and may lead to prosecution or civil proceedings. Licence number: 100023386.
Flintshire County Council, 2020.

Map Scale 1:2500

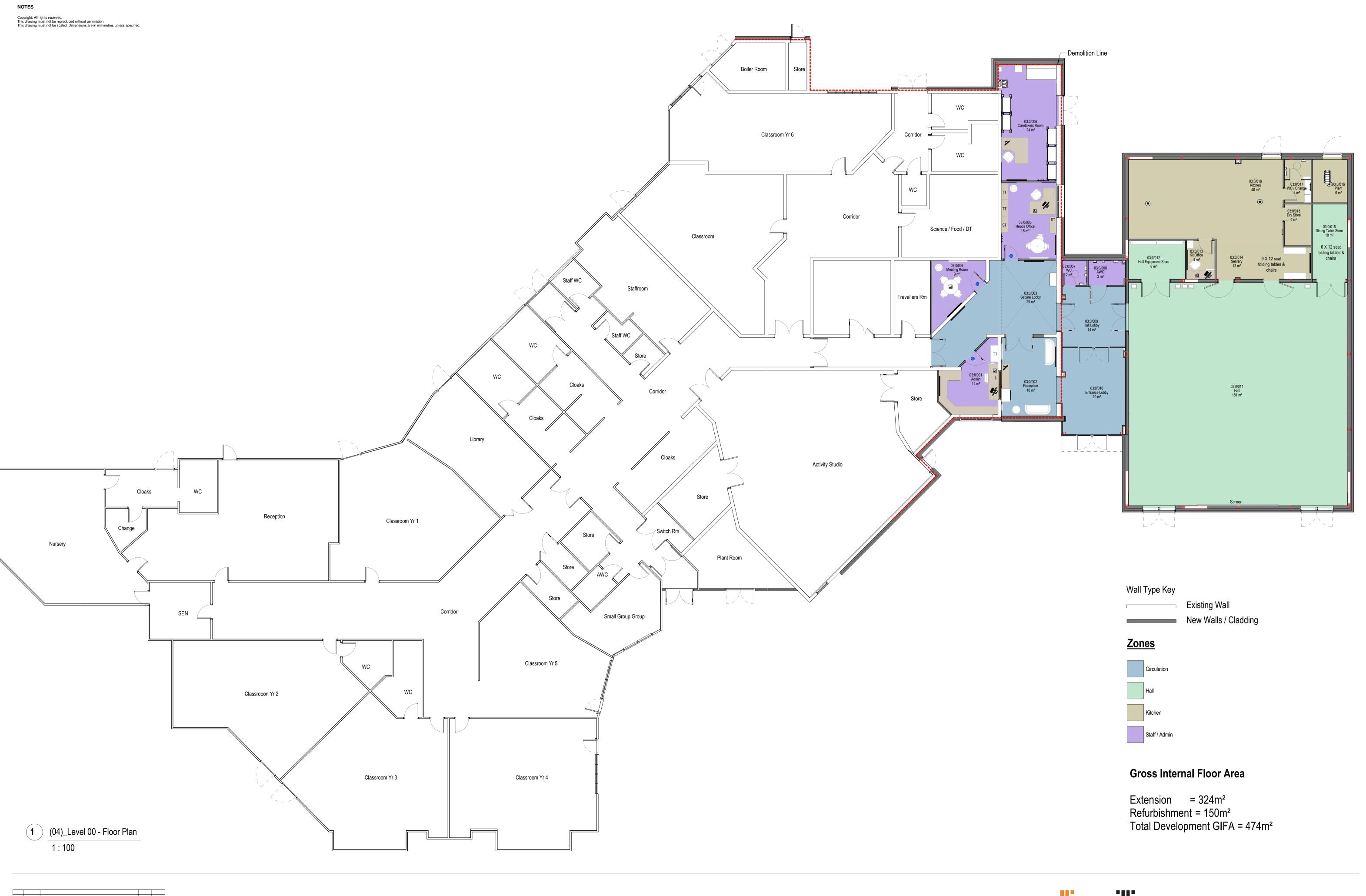
OS Map ref SJ 3168


Planning Application 61316















Zones BESD KS3 BESD KS4 Circulation Shared Space Short Term Intervention Staff & Admin

2 Level 01 - First Floor Plan

1:100



<u>Zones</u>

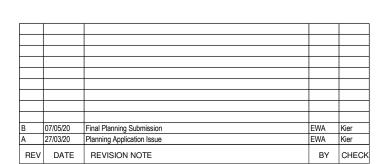
Key Stage 2 Learning Centre KS3/4

> Shared Space Staff & Admin

> > **Gross Internal Floor Area**

Ground Floor 893m² First Floor 748m²


Total Gross Internal Floor Area = 1641m²



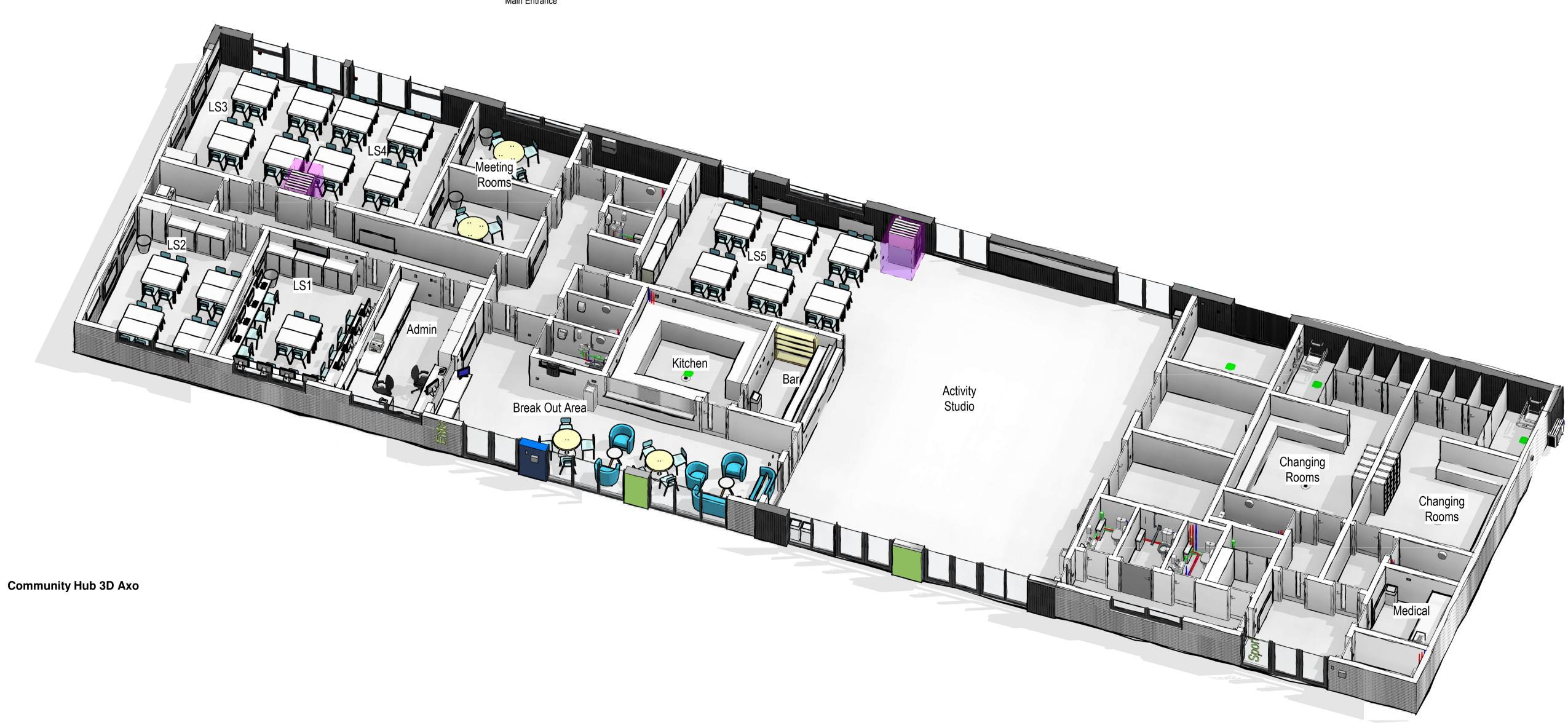


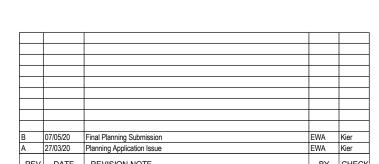
Community Hub - Floor Plan






Gross Internal Floor Area 600m²

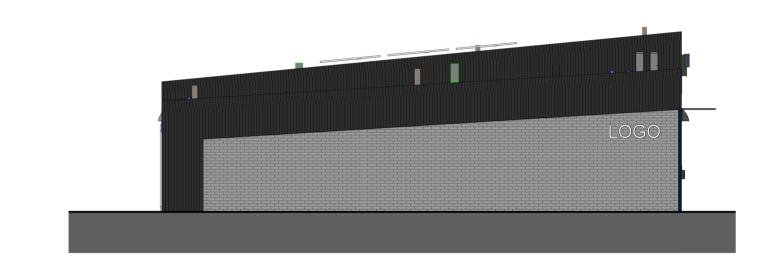




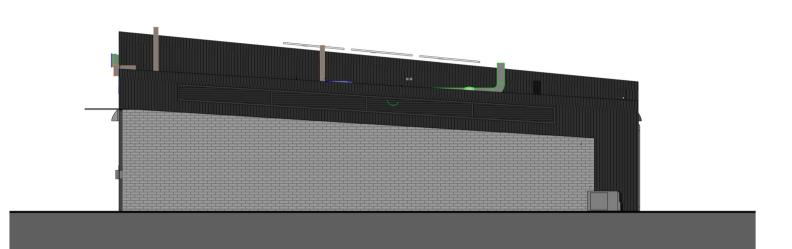




1 Elevation - East




2 Elevation - South



4 Elevation - North



3 Elevation - West

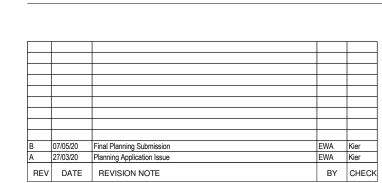


Eurobond - Europanel (or similar) Green and blue panels



Sinusoidal Cladding - RAL 9011







Copyright: All rights reserved.

This drawing must not be reproduced without permission.

This drawing must not be scaled. Dimensions are in millimetres unless specified.

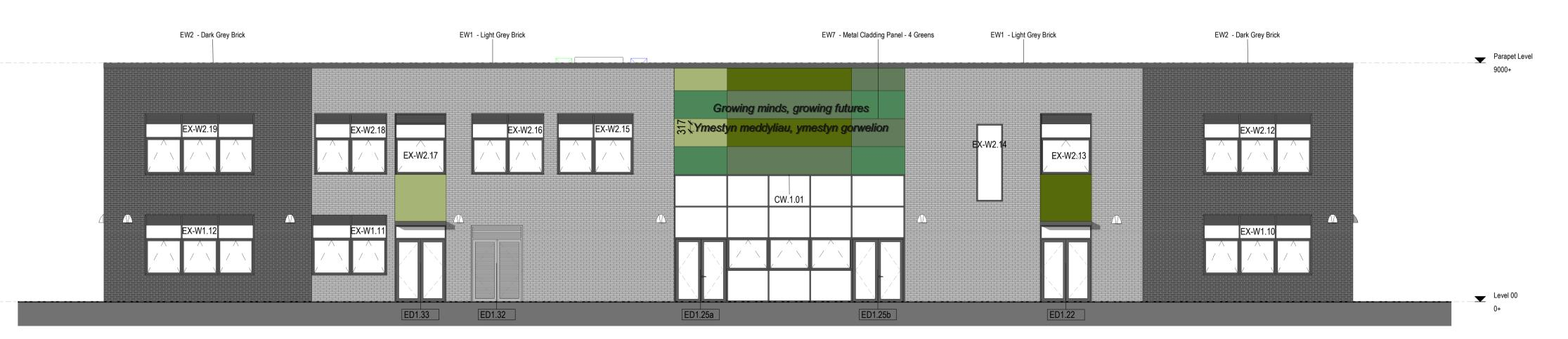
Note Text Note Number




3 Elevation - North



1 Elevation - East 2 Elevation - West



4 Elevation - South



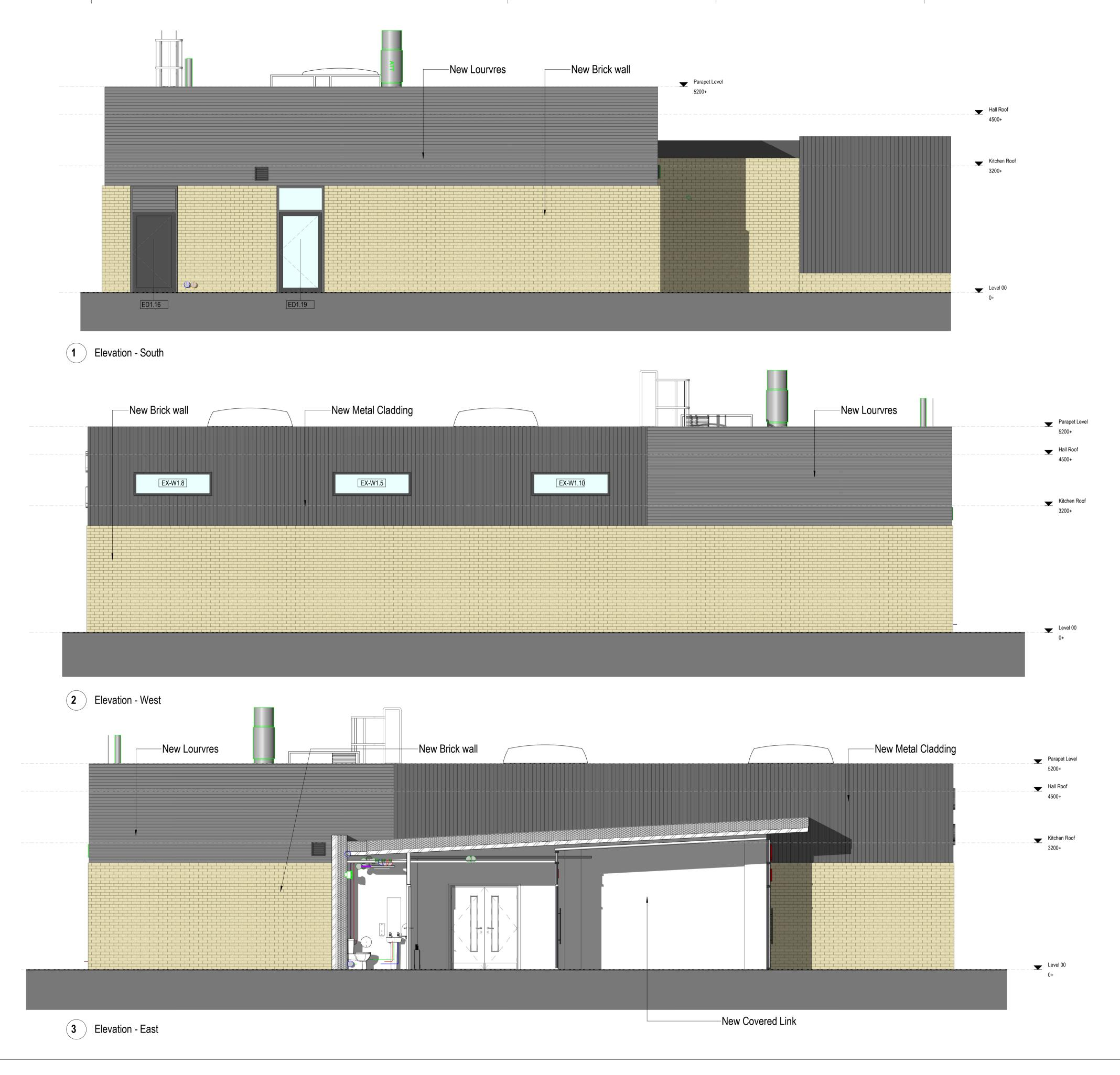
DRAWN BY | SW

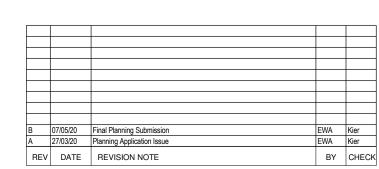
 $_{\mathsf{REV}}$ B

DATE | 26/12/19



Copyright: All rights reserved.
This drawing must not be reproduced without permission.
This drawing must not be scaled. Dimensions are in millimetres unless specified.







 $_{\mathsf{REV}}$ B